## TERRYBERRY, A MOUNTAIN HERITAGE NAME By Robert Williamson

I began teaching at the brand new Westmount Secondary School in 1962. There was a student in one of my classes named Terryberry. Having grown up in the lower east city I thought the name seemed a bit unusual. Little did I realize that the Terryberry name descended from a pioneer family that had once owned all the land within a half mile radius of Westmount High School or that it was an anglicized phonetic version of the German sir name Durenburger.

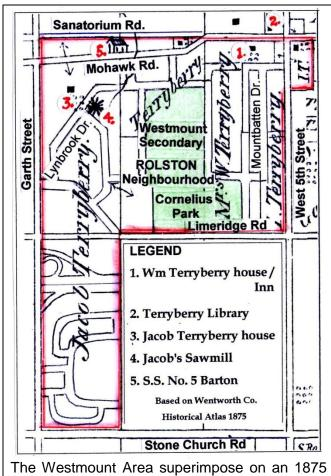
The name arrived in North America via the state of New Jersey when Stofel (Stephen) Durenburger emigrated there in 1738. After the American revolution, his grandson William became a later Loyalist and followed thousands of immigrants to the Niagara peninsula ending up in Barton Township on the mountain in 1810. He and his wife Anne (Young) settled on 168 acres of land on the south side of Mohawk Road between present day West 5th and Garth Streets.

They built a very large two-storey house on the site (Map # 1), but as they quickly became empty nesters, it was converted to an inn to accommodate the busy stage coach traffic on the Mohawk Trail. The second floor had a large room that could be used for community meetings or dances.

Their son Jacob built a farm house and a sawmill (Map #3 & 4) on an extended tract of land from Sanatorium Road to Stone Church Road. He donated a parcel of land so that a district school S.S. No. 5 could be built in 1882. In time it became known as the Mohawk Trail School (Map # 5).

It is curious to note that the City Planning Department designated the Terryberry district with its former inn, school, sawmill and large settlement tract as the Rolston Neighbourhood, so named for an obscure pioneer and first Hamilton Court Crier 1830- 1835. To add further to the confusion, the city's Terryberry Library (Map # 2) across Mohawk Road from the Terryberry tract, sits on land that was owned by J.T. Johnson.

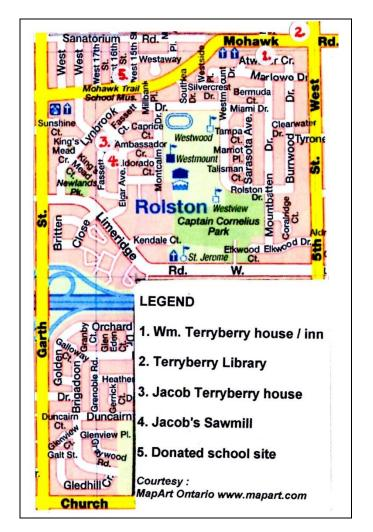
The Hamilton Mountain Heritage Society will feature the story of the Terryberry Community in more detail at its next public meeting (see the footnote for details). (353 words)

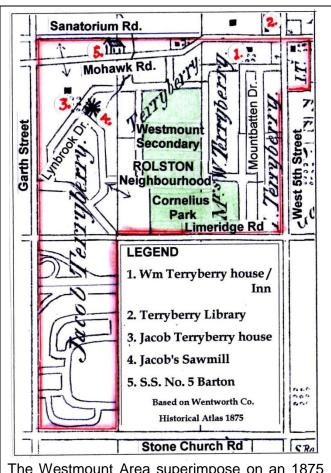


The Westmount Area superimpose on an 1875 Wentworth County Historical Atlas.

Robert Williamson

**Mountain Memories**, by **Robert Williamson** is prepared for the Hamilton Mountain Heritage Society and appears monthly in The Mountain News.





The Westmount Area superimpose on an 1875 Wentworth County Historical Atlas.

Robert Williamson